

International Journal of Advanced Research in Science, Communication and Technology (IJARSCT)

Volume 2, Issue 2, May 2022

Advanced Lane Detection System for the Driver Assistance

Manisha Anil Dere¹, Sanket Bhashkarrao Yengle², Kamlesh W. Kelwade³ Students, Department of Computer Science and Engineering^{1,2}

Faculty, Department of Computer Science and Engineering³ Ajuman College of Engineering and Technology, Nagpur, Maharashtra, India

Abstract: Modern methods especially take route detection as a pixel problem-intelligent separation, difficult to deal with the challenge of challenge conditions and speed. Inspired by human vision, the recognition of the potential strong occlusion and extremely light conditions are based primarily on context general and global knowledge. Encouraged by this comment, we propose a novel, a simple yet effective design aimed at fast-paced and challenging. Specifically, we treat the route finding process as line-based problem solving using world features. With the help of line-based selections, our design can significantly reduce calculation costs. Great use a welcoming place in the global arena, we can also tackle a challenging situations. Moreover, based on construction, we also suggest building loss clearly show the structure of the routes. Comprehensive testing for two-way detection-benchmark data sets indicate that our method can reach the state of artistic performance in both speed and accuracy.

Keywords: Lane Detection System

I. INTRODUCTION

It talks about information, in India about 50% of all road accidents described are the result of drivers error or slow response time. Recently, many researchers are working on smart cars to reduce road accidents and ensure safe driving. With the advent of technology, many strategies have had is designed to inform drivers about the unthinkable departure or crash of a railway, a railway structure and additional car spaces on the roads. Route getting on the road has become very important an outstanding issue as it provides significant features in the case of intelligent vehicles. It is a challenging task to find a route as an installation image it becomes noisy because of the diversity of the environment. In recent years, a lot of research related to route acquisition has been established on the basis of in the use of sensors, camera, lidar, etc. proposed a strategy for the departure of multiple sensory pathways a warning that used a road map with a GPS road receiver overhead acquisition. The authors suggest a how to use lidar with a monocular camera that was being able to see the route in real time. I lidar or sensors receive data directly from environment, and devices do not depend on it weather conditions which are the main advantages. However, GPS adjustment is 10-15 m, and the cost of lidar is very high in comparison, which are the worst of the methods. With the rapid growth of computer vision-based technology, the camera has become more popular that it can capture any local position in any way. To date, research has been conducted using vision-based strategies, a process achieved potential effects on the Caltech route database. See presented mainly three route acquisition strategies. These are inverse perspective mapping (IPM) i.e. used to complete the viewing effect, image filtering used to eliminate noise through a candidate route generation, and the model of the route model that finds the lines open street photos. Otherwise, this process affects model compatibility, but reliability and efficiency of the system is not available here. Strategies that have been the proposed one has difficulty seeing the route in the middle in the event that the lines are not fully visible. Some systems are like that developed based on available edge acquisition reduced to a few precision with a track-like sound due to lens flare effect. In addition, technical based on color symbols work well although the light changes quickly. Optical flow can solving problems that have arisen in the previous strategies, but requires higher integration capacity it cannot work promisingly on the road without texture. In addition, some strategies have been developed using the concept of decay area to find a route on the streets. Gabor filters with texture used to see the route. They use adaptive a soft voting system that measures the extinction zone as well separate the level of confidence of the texture stand. Rate performance detection route of built and unpaved roads, how to use a rating for perishable points are presented. With the change of place, however, the point

Copyright to IJARSCT www.ijarsct.co.in DOI: 10.48175/IJARSCT-3636



International Journal of Advanced Research in Science, Communication and Technology (IJARSCT)

Volume 2, Issue 2, May 2022

disappears it cannot be accurately measured which is greater obstacles to these approaches. In this paper, we have introduced a computer vision-based strategies can effectively detect routes in any the surrounding environment. For a more accurate map, vision modification applied after the limit.

II. RELATED WORK

A few computerized visual studies have been suggested in the most recent years associated with the discovery of the route. Many institutions have long been operational suggest an effective route finding system. Research related to this area are summarized as follows. Lee and Nyanga proposed real-time route acquisition An algorithm with a Generate Territory (ROI) that knows work with high volume and brief response time. The system used a Kalman filter and a bit square measurement of the flow of a line follow-up work. The system detects the route once track the route and present a plan able to identify the route and distinguish it by using stereo concept for advanced theme Driver Assistance Programs (ADAS). They suggest a route acquisition model using the concept of District of Interest (ROI), as well as the dividing function, they used the structure of the Convolutional Neural Network (CNN) i.e. trained with the database to distinguish right or left route. However, the system failed to recognize the routes as the contrast image was a sound designed for route detection and departure a warning system for determining the region you are interested in (ROI) in the region closest to the vehicle. ROI is divided into non-perishable pieces and get the episode gradients and chunk angles, two basic masks upgraded which reduces computer complexity. Driving conditions are divided into four categories, too departure plan is developed in relation to the route adoption results. From the test results, it shows that the route acquisition rate is 96.12% and the departure warning rate is 98.60%. However, it takes a lot of processing time compared to make a computer straight and horizontal gradients, introduce a route finder based on the scale of the extinction point. System used a possible voting method to obtain extinction points for route sections at the beginning. The actual route sections were determined by setting a limit of disappearing points and line direction. In addition, to assess the rate of route discovery in real time between frames a similarity plan that minimizes false positives adoption rate. As the geometric structures of the track do not they are clearly different, the real-time testing system was under postulation. However, the system cannot be worked on sleeveless roads. paved the way for the perishable the detection method for many curved paths. System combining information of variance with route marking a process that can measure PVP in non-flat road conditions. Unwanted information for obstacles removed by comparing fair and just inequalities prices. In addition, the PVP rating affected by outliers in the operation of Least Squares Fitting as well sometimes unsuccessful route detection occurs due to the selection of the peak value of the addition and subtraction. has developed a dual-route tracking system blob analysis. To eliminate the viewing effect from the streets, the system used the place of extinction the discovery and planning of the opposite view. The binary blob sorting and blob verification methods are suggested to improve the efficiency of the route finding system. System results show average the multi-line data acquisition rate is 97.7%. However, the system failed to work in real time nature. builds a way to mark the route using spatiotemporal images collected from video. Spatiotemporal image created by stacking a set of pixels extracted from a horizontal scanner having a standing position throughout the framework and time axis. Hough transform is used in collected images to see routes. The system works very well for short word sounds like stray lines or blocked by cars. The system got good computational performance and a high level of acquisition. proposed a route-finding method based on the opposite map view (IPM). Adaptive threshold The process is used to convert an embedded image into a binary image, and pre-defined route templates are used select candidates to mark the line. RANSAC has been removed outliers, and the Kalman filter tracks the routes to road areas.Reached the discovery of multiple lanes process based on ridge and inverse attribute map view (IPM). Features available the output has four local objects as the same route is distributed with slight variation in x-axis in IPM image Integration-based methods are used to perform find routes by combining route features close by all high places of origin.

III. THE PROPOSED METHODOLOGY FOR LANE DETECTION

4.1 Preprocessing

The processing stage has an important feature of marking lines. The main purpose of the pre- processing to amplify contrast, eliminate noise and produce an image on the edge of the corresponding input picture. At this stage, the images are not distorted to make it happen restore line integrity, helping to identify the route lines. The difference between the (real)

Copyright to IJARSCT www.ijarsct.co.in

IJARSCT



International Journal of Advanced Research in Science, Communication and Technology (IJARSCT)

Volume 2, Issue 2, May 2022

distortion and the distorted images are clear. Curved lines now Exact. Camera matrix with distortion coefficients using chessboard images are included in OpenCV. Here, can be achieved by gaining internal angles

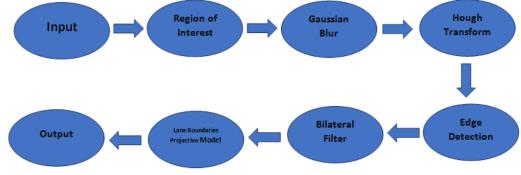


Figure 4(a): Block Diagram of Proposed System

4.2 Region of Interest

The area of interest (ROI) in the area of the image that the person wants to present or allow further action. One can use high-level ROI activities to create multi-dimensional ROIs, for example a drawpolygon or a drawcircle in an openCV library. The main purpose of ROI is to reduce the part of the image so that it can be calculated faster and the image size can be reduced by making ROI. One can describe the multiple ROI in a picture. Generally, ROIs are defined as clusters of several pixels combined but can be defined as ROIs at higher values, where it is not necessary for regions to coalesce. Common use of ROI to produce a binary image mask is defined as a combination of 0 and 1 in the image file matrix. The ROI pixels are set to 1 white and the pixels outside the ROI are set to 0 which means Black in Mask Image. There are two pictures shown below that show what a person's image might look like after focusing only on the area you are interested in.




Figure 4.2: Line 1 Original Images, Line 2 Pre-Processed Images, Line 3 Region of Interest Selection, Line 4 Region of Interest Cut

4.3 Gaussian Blur

We use a Gaussian blur also known as Gaussian smoothing, while refining the image. Usually reducing image volume and reducing details, is the most widely used result in image software. We get the result by making our image brown using Gaussian work. The work is named after renowned mathematician and scientist Carl Friedrich Gauss. Gaussian smoothing is widely used in the pre-processing phase for route detection in computer visual algorithms. To enhance image formats with different scales we have used Gaussian Blur. Statistically, applying Gaussian blurring in an image is tantamount to associating the image with Gaussian work. This is also called the Two dimensional Weierstrass transformation.

4.4 Hough Transform

Hough Transform is a method used to extract features that can be used in image analysis and digital image processing. Traditional Hough Transform is used primarily to identify lines in images. There was difficulty finding straight lines, circles,

Copyright to IJARSCT www.ijarsct.co.in

DOI: 10.48175/IJARSCT-3636



International Journal of Advanced Research in Science, Communication and Technology (IJARSCT)

Volume 2, Issue 2, May 2022

etc. in the automatic analysis of digital images. The edge detector was used in the pre-processing phase to detect points in the image lying on the desired curve but due to a problem in the image, some pixels were missing from the required curve. So to solve this problem Hough Transform is used. Hough Transform is an effective tool for finding straight lines in images, even when there is noise and closure. By calculating a unique number for each line that may pass through the image area, it is able to find the prominent lines in the image. By selecting a set of image object pixels, edge pixels can be grouped into an object category.



Figure 4.4: Original Images vs Hough Transform

4.5 CannyEdge Detection

This method is based on the idea of pointing points in an image when the brightness of the image changes significantly. Edge is defined as a fixed set of curved line segments. This set contains points where the image brightness changes significantly. Edge Detection is a tool used for image processing for feature detection as well as extraction. This algorithm greatly reduces the data to be processed and may delete less important information while conserving important image elements. If this algorithm is successful, the task of translating the information with the first image can be simplified. An algorithm for cutting edge called a canny edge detector is used to find edges in an image. This method uses a multi-stage algorithm and aims to find the right edge detection. Canny edge detector is an edge detection algorithm that uses a multi-stage algorithm to detect edges in images. Its purpose is to obtain the right edge.



Figure 4.5(b): Canny Edge Detection

4.6 Bilateral Filter

It is a simple and repetitive process that makes the image smooth while preserving the edges. The basic premise behind a two-state filter is that two pixels should be closer to one another. This filter divides the image into larger features i.e. textures and smaller scale features i.e. texture. In this filter, each representative is replaced by a weighted average of its neighbors. Two strengths are shown by these weights: parallelism between the neighbors and the average sample so that the same samples are given greater weight and the proximity of the neighbor with the middle sample so that the nearest samples are given greater weights.

4.7 Lane Boundaries Projective Model

This model shows a straight line and sharp edges of the curve very well. Using the route model, the gradient direction feature, the potential function and previous route information, the posterior trajectory can be detected. Then using an algorithm for optimizing particle swarm, higher route potential can be achieved. Thereafter the route boundary is set and the geometric structure of the route can be accurately calculated using the route model

IJARSCT



International Journal of Advanced Research in Science, Communication and Technology (IJARSCT)

Volume 2, Issue 2, May 2022

V. EXPERIMENTAL SETUP

The proposed system is executed in python language on a laptop with Intel Core i9-11900H CPU @ 4.9GHz x8. We have used OpenCV library in Python programming language with Ubuntu 20.04. Jupyter Notebook is an integrated development environment which is used to fulfill our goal.

VI. CONCLUSION




Figure 6: Line 1 Original Images, Line 2 Region of Interest Selection, Line 3 Region of Interest cut Line 4 Edge Detection, Line 5 Lane Detection

In this paper, the algorithm for finding a route is carefully considered. Route finding method based on conventional image analysis and route acquisition based on in-depth study are analyzed and compared to solve route acquisition problem under complex conditions such as shadows and obstacles. To improve the efficiency of the central computer, a two-branch training network and a customized training network based on semantic segmentation are proposed, and a combination of automotive curve calculations and real engineering can improve the linear network acquisition network.

In the transformation of the opposite view, the use of a fixed conversion matrix will create errors when the earth changes, which will cause the extruded space in infinity to go up or down. We have trained the neural network with a custom loss function that can automatically predict the parameters of the variable matrix parameter. Replaced routing points with secondor third-tier polymers. Predictability is based on image input, which allows the network to adjust the prediction parameters when the ground plane changes, making the model more stable. The final test shows that the model in our paper has the best performance in situations such as insufficient lighting and destruction of the track line.

REFERENCES

- [1]. A. Mammeri, A. Boukerche, and Z. Tang, "A real-time lane marking localization, tracking and communication system," Computer Communications, vol. 73, pp. 132–143, 2016.
- [2]. C. J. Chen, B. Wu, W. H. Lin, C. C. Kao, and Y. H. Chen, "Mobile lane departure warning system in," in Proceedings of the 2009 IEEE 13th International Symposium on Consumer Electronics, pp. 1–5, 2009
- [3]. J. W. Lee, C. D. Kee, and U. K. Yi, "A new approach for lane departure identification," in Proceedings of the IEEE IV2003 Intelligent Vehicles Symposium, pp. 100–105, 2003.
- [4]. H. Chen and Z. Jin, "Research on Real-Time Lane Line Detec- tionTechonogy Based on Machine Vision," in Proceedings of the 2010 International Symposium on Intelligence Information Processing and Trusted Computing (IPTC), pp. 528–531, Huang- gang, China, October 2010.
- [5]. H. Aung and M. H. Zaw, "Video based lane departure warning system using hough transform," in Proceedings of the Interna- tional Conference on Advances in Engineering and Technology, pp. 85–88, Singapore, 2010.