

International Journal of Advanced Research in Science, Communication and Technology (IJARSCT)

International Open-Access, Double-Blind, Peer-Reviewed, Refereed, Multidisciplinary Online Journal

Volume 4, Issue 3, November 2024

# **Intelligent Traffic Lane Management System**

Ms. Rajashree Thosar, Sarthak Pampattiwar, Prathmesh Gidage, Pravin Khakale Department of ETN

G. H. Raisoni College of Engineering and Management, Pune, Maharashtra, India

Abstract: Traffic congestion in urban areas has become a significant challenge, resulting in increased travel times, environmental pollution, economic losses, and heightened stress levels among commuters. Traditional traffic management systems often struggle to adapt to dynamic traffic conditions, leading to inefficient utilization of roadways and suboptimal traffic flow. To address these pressing issues, we propose an Intelligent Traffic Lane Management System (ITLMS) designed to optimize traffic flow, enhance road safety, and reduce the environmental impact of vehicular emissions. The ITLMS leverages advanced technologies, including video acquisition, image processing, and Optical Character Recognition (OCR), to effectively manage lane utilization and monitor vehicle speeds in real-time. By capturing high-resolution video footage of traffic conditions and analyzing this data, the system can make informed decisions that improve traffic distribution across lanes. The expected outcomes of implementing the ITLMS include a significant reduction in traffic congestion, shorter travel times, enhanced road safety, lower emissions, and fuel savings. Furthermore, this system aims to increase overall road capacity, ensuring a more efficient and sustainable urban transportation network. Ultimately, the ITLMS represents a modern solution to the growing problem of urban traffic congestion

Keywords: Open CV, Convolutional Neural Network, Decision Making

### I. INTRODUCTION

### 1.1 Background

Urbanization is a global phenomenon that has significantly transformed the landscape of cities over the past few decades. As populations in urban areas continue to swell, the number of vehicles on the road has increased exponentially. According to the United Nations, over 55% of the world's population currently lives in urban areas, a figure expected to rise to 68% by 2050. This rapid urbanization has resulted in severe challenges, particularly in the domain of transportation. Traffic congestion, road accidents, and pollution have become pressing issues that hinder economic growth, affect public safety, and diminish the quality of life for city dwellers.

Traditional traffic management systems, which often rely on static traffic signals, manual monitoring, and inflexible scheduling, struggle to cope with the dynamic nature of modern traffic patterns. These outdated approaches are inefficient, often leading to long wait times, increased fuel consumption, and heightened frustration among drivers. Furthermore, with the rise of ride-sharing services, electric vehicles, and autonomous driving technologies, the landscape of urban transportation is rapidly evolving, necessitating a more sophisticated and adaptable approach to traffic management.

### 1.2 Importance of Intelligent Traffic Management

The Intelligent Traffic Lane Management System (ITLMS) is designed to address the shortcomings of traditional traffic management methods by integrating advanced technologies such as artificial intelligence (AI), machine learning (ML), and the Internet of Things (IoT). ITLMS facilitates real-time monitoring and management of traffic conditions, allowing for dynamic adjustments based on actual road usage rather than predetermined schedules.

By leveraging data from various sources, including cameras, sensors, and traffic counts, ITLMS provides a comprehensive view of traffic flow and vehicle behavior. This information can be used to make informed decisions about lane usage, signal timings, and incident management. The result is a more responsive traffic management system that enhances road safety, improves traffic flow, and reduces environmental impact.

Copyright to IJARSCT www.ijarsct.co.in DOI: 10.48175/IJARSCT-22295



700



International Journal of Advanced Research in Science, Communication and Technology (IJARSCT)

International Open-Access, Double-Blind, Peer-Reviewed, Refereed, Multidisciplinary Online Journal

#### Volume 4, Issue 3, November 2024

### 1.3 Objectives of ITLMS

The primary objectives of the Intelligent Traffic Lane Management System include:

- Enhancing Traffic Flow: By analyzing real-time data and adjusting traffic signals and lane allocations accordingly, ITLMS aims to reduce congestion and improve overall travel times.
- Increasing Safety: ITLMS can significantly reduce the risk of accidents by ensuring that vehicles are appropriately directed to designated lanes and by providing timely alerts to traffic authorities regarding potential hazards.
- Optimizing Resource Utilization: The system is designed to make the best use of existing road infrastructure, thereby reducing the need for costly expansions or modifications to road networks.
- Facilitating Data-Driven Decisions: ITLMS equips traffic management authorities with the necessary tools to analyze traffic patterns, monitor system performance, and make data-driven decisions that enhance operational efficiency.

#### **II. LITERATURE SURVEY**

#### Deep Learning for Object Detection

Marwa A. Hameed and Zainab A. Khalaf (2024) conducted an extensive review of object detection methods, focusing on the evolution of traditional techniques to modern deep learning-based approaches. The study emphasizes applications like real-time and 3D object detection, highlighting frequently used datasets and evaluation metrics. Their work provides insights valuable for academics and practitioners exploring advanced detection models.

#### **Scalability in Object Detection**

M. Kaushal, B. S. Khehra, and A. Sharma (2023) explored scalable deep learning models for visual identification tasks, particularly in time-sensitive scenarios. They compared one-time training approaches with incremental learning methods, demonstrating the computational challenges and knowledge retention advantages of each. Their findings underscore the importance of adaptability in dynamic environments.

#### **YOLO for Traffic Management**

Kunekar et al. (2023) applied the YOLO algorithm to traffic environments, demonstrating its effectiveness in object detection and tracking across sequential frames. The paper discusses the simplicity and efficiency of YOLO in identifying objects' positions and trajectories, contributing to advancements in traffic management systems.

### **Multispectral CNN for Classification**

A study by various authors proposed a novel VGG-based convolutional neural network for sugar beet classification using multispectral sensors. By leveraging 3-channel and 5-channel hyperspectral datasets, the model showcased how sensor-specific configurations improve classification accuracy. Their methodology highlights the importance of dataset customization in machine learning applications.

### Advancements in Object Detection Frameworks

. Xiao et al. reviewed the transition from traditional object detection frameworks, such as Haar cascades and HOG-SVM, to deep learning techniques like CNNs. Their analysis categorized object detection models into two-stage (e.g., Faster R-CNN) and single-stage (e.g., YOLO, SSD) frameworks, discussing trade-offs between precision and speed.

### YOLO: A Unified Framework

J. Redmon et al. introduced YOLO (You Only Look Once), a framework that integrates object detection and classification into a single neural network. YOLO's unique regression-based approach delivers high-speed processing, making it ideal for real-time applications. The study demonstrates YOLO's adaptability across diverse datasets.

### **Single-Shot Detection for Real-Time Applications**

W. Liu et al. presented the Single Shot Multibox Detector (SSD), which eliminates the need for region proposals, enabling faster object detection. SSD employs multiscale feature maps and predefined anchor boxes, improving accuracy for objects of varying sizes.

### **Recent Trends in Object Detection**

H. Zhang and X. Hong provided a comprehensive review of advancements in object detection, comparing frameworks like Faster R-CNN, SSD, and YOLO. The study emphasized innovations like feature pyramids and attention

mechanisms, which enhance model performance across varied applications. Copyright to IJARSCT DOI: 10.48175/IJARSCT-22295 www.ijarsct.co.in





International Journal of Advanced Research in Science, Communication and Technology (IJARSCT)

International Open-Access, Double-Blind, Peer-Reviewed, Refereed, Multidisciplinary Online Journal

#### Volume 4, Issue 3, November 2024

#### **CNNs and Their Evolution**

A. Dhillon and G. K. Verma reviewed the evolution of convolutional neural networks, from early models like LeNet to advanced architectures such as ResNet and Inception. They discussed training methodologies, including transfer learning and fine-tuning, which are crucial for improving performance in domains like autonomous driving and medical imaging

#### **III PROPOSED METHODOLOGY**

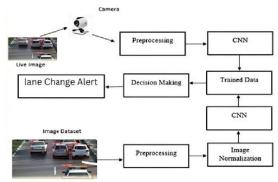


Figure 1: Proposed System Overview

The proposed model for the identification of weed in the onion crop is explained in detail with below mentioned steps. Step 1: Dataset preparation: This is the initial step of the proposed system where two Vehicles on Highway Lanes of size are constantly driving in their respective lanes. One Lane consist Heavy Vehicle & One Lane consist normal Vehicle. Around some 2000 images of these Heavy & normal vehicles are collected through the OpenCV cv library using the python programming language. To train the suggested system for vehicle identification, the acquired images are divided into training and testing segments.

Step 2: Pre-processing: Using a few parameters, such as rescaling with 1:255, a shear range of 0.2, and a zoom range of 0.2, an image data generator object is made for the Keras Python library class. For 64 batches with class mode binary, the training and testing objects for the corresponding dataset images are resized to  $150 \times 150$ . As outlined in the following phase, the convolutional neural network is trained on the dataset over a period of 200 epochs.

Step 3: Convolution neural network (CNN): training Using the Python keras and tensor flow libraries, a convolution neural network is used to train the acquired images.

A sequential neural network model is used for the three layers of neurons in order to facilitate deployment. 32 3x3 kernels and the activation function Relu for the specified dimension and colour channel of 3 are configured in the first Layer.

A max pooling layer is added after the first layer. Like the first layer, the second and third layers are constructed similarly. After the three layers, a flatten layer with an activation and a dense layer of size 100 stops the training process.

First layer is added with a max pooling layer at the end. The second and the third layers are also built similar to the first layer. After the 3 layers a flatten layer is stopping the process of training with a dense layer of size 100 and with an activation function called Relu. Then finally the data is gathered using another dense layer of uni size along with the activation function sigmoid. An adam optimizer is used to optimize the precision of neuron values, this finally yields a trained data to store in a file with an extension of. H5. The Whole learning process through CNN is shown in the below mentioned architectural table

Step 4: Decision Making- This is the step where testing process is conducted by feeding the live vehicle images, Where the vehicles try to change their respective lanes. After the photos have been streamed using the open CV object, the CNN procedure is applied, and the trained model stored with the extension h5 is loaded. Using the if-then rules, the obtained prediction is utilized to determine whether to change lanes or not. A sample image and WhatsApp are used to notify the appropriate former.

Copyright to IJARSCT www.ijarsct.co.in DOI: 10.48175/IJARSCT-22295





International Journal of Advanced Research in Science, Communication and Technology (IJARSCT)

International Open-Access, Double-Blind, Peer-Reviewed, Refereed, Multidisciplinary Online Journal

Volume 4, Issue 3, November 2024	
Layer	Activation
32 X 3 X 3 2D	Relu
MaxPooling2D	
32 X 3 X 3 2D	Relu
MaxPooling2D	
32 X 3 X 3 2D	Relu
MaxPooling2D	
Flatten	
Dense 100	Relu
Dense 1	Sigmoid
Adam Optimizer	

Figure 2: CNN Architecture

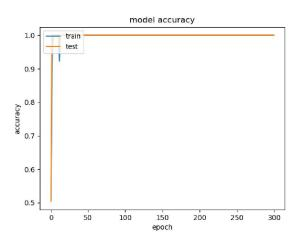
### IV. RESULTS AND DISCUSSIONS

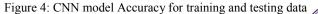
The proposed methodology for the detection of the Vehicles on the Lane is deployed using the python programming language through the anaconda distribution and spyder IDE. The proposed model deployed in windows based Core i5 processor machine with 8GB of primary memory. For the evolution of the proposed model live Vehicle Lane Detection and then thousands of images streamed from the camera to form the testing and training images. The obtained images are used for the deployment of the model as explained in the prior step. The captured images from the live Vehicle Lane Detection are shown in the below figure 15



Figure 3: Heavy & Normal Vehicles In their respective Lanes

The model is executed for 200 epochs to achieve the best accuracy as show in the figure 4 and 5 for Accuracy and loss plot respectively.





Copyright to IJARSCT www.ijarsct.co.in DOI: 10.48175/IJARSCT-22295

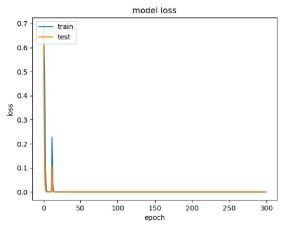





International Journal of Advanced Research in Science, Communication and Technology (IJARSCT)

International Open-Access, Double-Blind, Peer-Reviewed, Refereed, Multidisciplinary Online Journal

#### Volume 4, Issue 3, November 2024










Figure 6: R Lane1(Heavy Vehicle)






Figure 7-Lane2(Normal Vehicle)

#### V. CONCLUSION AND FUTURE SCOPE

The Intelligent Traffic Lane Management System (ITLMS) presents a modern solution to the growing problem of urban traffic congestion. By leveraging advanced technologies such as real-time video acquisition, deep learning-based object detection, and dynamic lane management, the system offers a significant improvement over traditional traffic control methods.

ITLMS can efficiently manage lane utilization, reduce travel times, and enhance road safety by adapting to real-time traffic conditions. Its ability to identify vehicles, adjust lane allocations, and regulate vehicle speeds makes it a robust and scalable solution for modern cities. Additionally, by reducing idle times and preventing congestion, the system can also lower fuel consumption and minimize environmental impacts, contributing to greener urban environments.

As cities continue to grow and traffic patterns become more complex, the integration of intelligent systems like ITLMS will be essential for sustainable urban transportation. The proposed system, with its combination of advanced image processing techniques, deep learning algorithms, and real-time data analytics, has the potential to transform traffic management and significantly improve the quality of life for commuters and city dwellers alike.

The successful implementation of ITLMS can serve as a model for future intelligent transportation systems, providing a foundation for further innovations in smart city development and the future of urban mobility.

Copyright to IJARSCT www.ijarsct.co.in DOI: 10.48175/IJARSCT-22295



704



International Journal of Advanced Research in Science, Communication and Technology (IJARSCT)

International Open-Access, Double-Blind, Peer-Reviewed, Refereed, Multidisciplinary Online Journal

#### Volume 4, Issue 3, November 2024

#### REFERENCES

[1] Marwa A. Hameed, Zainab A. Khalaf, "A survey study in Object Detection: A Comprehensive Analysis of Traditional and State-of-the-Art Approaches", Journal of Basrah Researches (Sciences), ISSN: 1817-2695, 2024

[2] M. Kaushal , B. S. Khehra& A. Sharma. "Soft Computing Based Object Detection and Tracking Approaches: Stateof-the Art Survey". Applied Soft Computing. 70, 2023, 423-464.

[3] Kunekar, P.; Narule, Y.;Mahajan, R.; Mandlapure, S.;Mehendale, E.; Meshram, Y. Traffic Management System Using YOLO Algorithm. Eng. Proc. 2023, 59, 210.

[4] M. Ahmed, K. A. Hashmi, A. Pagani, M. Liwicki, D. Stricker, and M. Z. Afzal, "Survey and performance analysis of deep learning based object detection in challenging environments," Sensors, vol. 21, no. 15. 2021. Doi: https://doi.org/10.3390/s21155116.

[5] L. Jiao et al., "A Survey of Deep Learning-Based Object Detection," IEEE Access, vol. 7, pp. 128837–128868, 2019, Doi: <u>https://doi.org/10.1109/ACCESS.2019.2939201</u>. 5

[6] Y. Xiao et al., "A review of object detection based on deep learning," Multimedia Tools and Applications, vol. 79, no. 33 34, pp. 23729–23791, 2020, Doi:https://doi.org/10.1007/s11042-020- 08976-6.

[7] M. Jiang, S. Huang, J. Duan, and Q. Zhao, "Salicon: Saliency in context," in Proceedings of the IEEE conference on computer vision and pattern recognition, 2015, pp. 1072–1080.

[8] J. Redmon, S. Divvala, R. Girshick, and A. Farhadi, "You only look once: Unified, real-time object detection," in Proceedings of the IEEE conference on computer vision and pattern recognition, 2016, pp. 779–788. [9] W. Liu et al., "SSD: Single shot multibox detector," Lecture Notes in Computer Science (including subseries Lecture Notes in Artificial Intelligence and Lecture Notes in Bioinformatics), vol. 9905 LNCS, pp. 21–37, 2016, Doi: https://doi.org/10.1007/978-3-319-46448-0\_2.

[10] Z. Zou, K. Chen, Z. Shi, Y. Guo, and J. Ye, "Object Detection in 20 Years: A Survey," Proceedings of the IEEE, 2023, Doi: <u>https://doi.org/10.1109/JPROC.2023.3238524</u>.

[11] H. Zhang and X. Hong, "Recent progresses on object detection: a brief review," Multimedia Tools and Applications, vol. 78, no. 19. pp. 27809–27847, 2019. Doi:https://doi.org/10.1007/s11042-019-07898-2.

[12] A. Dhillon and G. K. Verma, "Convolutional neural network: a review of models, methodologies and applications to object detection," Progress in Artificial Intelligence, vol. 9, no. 2, pp. 85–112, 2020



