

International Journal of Advanced Research in Science, Communication and Technology (IJARSCT)

International Open-Access, Double-Blind, Peer-Reviewed, Refereed, Multidisciplinary Online Journal

Volume 4, Issue 2, July 2024

Wildlife Tracker using Deep Learning

Muhammed Hijas H¹, Renjini LR², Harikrishnan S R³

Student, MCA, CHMM College for Advanced Studies, Trivandrum, India¹ Assistant Professor, MCA, CHMM College for Advanced Studies, Trivandrum, India² Associate Professor, MCA, CHMM College for Advanced Studies, Trivandrum, India³

Abstract: Wildlife tracker using deep learning is a project aimed at developing a system that can automatically detect wild animals using deep learning techniques. Conservationists and researchers face challenges in accurately and efficiently detecting and monitoring wildlife populations in vast and often remote habitats. Traditional methods of wildlife monitoring, such as manual surveys or camera traps, are labour-intensive, time-consuming, and may not provide real-time insights into population dynamics or threats facing wildlife species. The proposed system aims to address these challenges by developing an automated animal detection system using the YOLOv8 object detection model. The system will be trained on a diverse dataset of wildlife images, encompassing various species and environmental conditions. Upon deployment, the system will analyse input images and accurately identify and localize animals within the scene in real-time. Through this approach, the system will provide conservationists and researchers with timely and actionable information for monitoring wildlife populations, assessing habitat health, and implementing targeted conservation interventions. Evaluation of the system's performance will involve metrics such as detection accuracy, precision, recall, and processing speed, ensuring reliable and efficient wildlife detection capabilities. Overall, the proposed system seeks to enhance wildlife conservation efforts by leveraging advanced technology to improve wildlife monitoring and management practices and provide real-time alert.

Keywords: Machine learning, Deep learning, Neural Network, Convolutional Neural Network, YOLOv8.

I. INTRODUCTION

The coexistence of humans and wildlife is integral to ecosystem health and biodiversity conservation. However, as human populations expand and habitats shrink, encounters between humans and wild animals are increasingly common, leading to conflicts and threats to both human safety and wildlife conservation efforts. In this context, the development of advanced technologies for the detection and monitoring of wild animals is essential for effective wildlife management and conflict mitigation strategies. Object detection algorithms have emerged as powerful tools for automatically identifying and localizing objects of interest within images or videos. Among these algorithms, YOLO (You Only Look Once) stands out for its real-time processing speed and high accuracy. In recent years, YOLO has gained prominence as an evolution of the YOLO series, offering improved performance and robustness in object detection tasks. In this study, we investigate the application of YOLO for wild animal detection, aiming to develop a reliable and efficient solution for identifying and tracking wild animals in diverse environments. We leverage the capabilities of YOLO to detect a wide range of species, including mammals, birds, and reptiles, in various natural habitats such as forests, grasslands, and wetlands.

II. LITERATURE REVIEW

Wildlife monitoring is essential for understanding species distribution, population trends, and habitat conditions. Traditional methods such as manual surveys and camera traps have been widely used but present several challenges. Manual surveys are labor-intensive and may not cover extensive or remote areas effectively, while camera traps, although useful, can be limited by the volume of data they generate and their inability to offer real-time analysis (Buckland et al., 2001; Rowcliffe et al., 2011). These traditional approaches can struggle with providing timely insights into the dynamics of wildlife populations and the threats they face. Recent advancements in deep learning have provided new opportunities for automating wildlife detection. Deep learning models, especially convolutional neural

Copyright to IJARSCT www.ijarsct.co.in DOI: 10.48175/IJARSCT-19253



350



International Journal of Advanced Research in Science, Communication and Technology (IJARSCT)

International Open-Access, Double-Blind, Peer-Reviewed, Refereed, Multidisciplinary Online Journal

Volume 4, Issue 2, July 2024

networks (CNNs), have shown significant promise in automating the analysis of large volumes of image data. Techniques such as object detection and image classification, driven by deep learning, are increasingly used to enhance wildlife monitoring (LeCun et al., 2015). YOLO (You Only Look Once) is a notable object detection model that excels in real-time image processing, making it suitable for dynamic environments where timely data is crucial (Redmon et al., 2016; Redmon & Farhadi, 2018). The YOLO model has become popular due to its speed and accuracy in object detection. YOLOv8, an iteration of this model, represents the latest advancements in real-time object detection. YOLOv8 offers improved performance over its predecessors, with enhanced accuracy and reduced computational requirements, making it well-suited for deployment in field conditions where computational resources may be limited (Bochkovskiy et al., 2020). YOLO's ability to process images quickly and efficiently allows for real-time animal detection, which is crucial for monitoring wildlife in remote and vast habitats. Effective training of deep learning models requires diverse and representative datasets. For wildlife detection, this means compiling a large dataset of images that includes various species and environmental conditions. Such diversity ensures that the model can generalize well across different scenarios and improve its detection accuracy (Kozlov et al., 2020). The use of extensive and varied datasets also helps in overcoming the challenges of detecting animals in different lighting conditions, backgrounds, and behaviors. To assess the performance of wildlife detection systems, several metrics are used, including detection accuracy, precision, recall, and processing speed. Detection accuracy measures the overall correctness of the system, while precision and recall provide insights into the model's ability to correctly identify and localize animals within images (Zhang et al., 2019). Processing speed is also critical, particularly for real-time applications, as it determines how quickly the system can analyze and respond to new data (Jiang et al., 2021). The development of an automated wildlife detection system using YOLOv8 addresses critical challenges in wildlife monitoring. By leveraging deep learning techniques, the proposed system aims to provide real-time, accurate, and efficient detection of wildlife, significantly improving conservation efforts. The use of diverse datasets and rigorous evaluation metrics will ensure the system's reliability and effectiveness, ultimately contributing to more effective wildlife management and conservation practices. easy way to comply with the Journal paper formatting requirements is to use this document as a template and simply type your text into it.

III. PROPOSED METHOD

The proposed system aims to revolutionize wild animal detection by integrating YOLO, an advanced object detection algorithm, into a comprehensive wildlife monitoring framework. By leveraging deep learning and neural network algorithms, the system enhances the efficiency and accuracy of detecting wild animals in images and videos, while minimizing human intervention and resource requirements. Key components include a YOLO-based detection model trained on annotated datasets of diverse wild animal species, a robust preprocessing pipeline for data preparation, and deployment infrastructure for real-time processing in various environments. Integration with existing monitoring platforms such as camera trap networks or UAVs facilitates seamless data collection and analysis, contributing to wildlife conservation and human safety efforts. However, challenges such as limited access to annotated datasets, resource constraints in remote environments, and ethical and legal considerations regarding privacy and animal welfare must be addressed. Robust solutions and adherence to regulations and ethical guidelines are essential to overcome these challenges and ensure the effectiveness of wildlife conservation and human safety initiatives in real-time, remote settings.

IV. ALGORITHM

Convolutional Neural Network(CNN)

A Convolutional Neural Network (CNN) is a deep learning model specifically engineered for analyzing structured grid data, like images. CNNs utilize convolutional layers to automatically and adaptively learn spatial hierarchies of features from input images. Each convolutional layer applies filters to the input, producing feature maps that highlight different aspects of the image. These layers are followed by pooling layers that reduce the spatial dimensions, retaining only the most important features. This architecture helps CNNs efficiently recognize patterns and objects in images. CNNs are widely used in tasks like image classification, object detection, and image generation due to the ability to learn and

Copyright to IJARSCT www.ijarsct.co.in DOI: 10.48175/IJARSCT-19253





International Journal of Advanced Research in Science, Communication and Technology (IJARSCT)

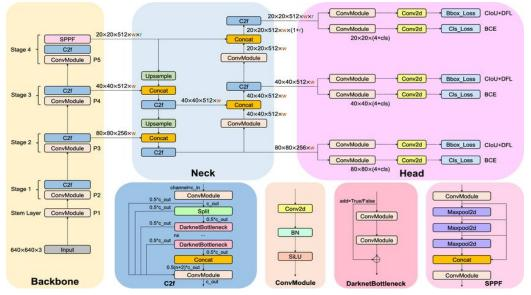
International Open-Access, Double-Blind, Peer-Reviewed, Refereed, Multidisciplinary Online Journal

Volume 4, Issue 2, July 2024

generalize from visual data. They significantly outperform traditional methods by leveraging deep layers to extract increasingly complex features from raw image data.

YOLOv8

YOLOv8 (You Only Look Once version 8) is an advanced object detection algorithm designed for efficient object identification and localization in images or video frames. Unlike traditional multi-stage detection methods, YOLOv8 treats object detection as a unified regression problem, simultaneously predicting bounding boxes and class probabilities. Its architecture features a backbone network, such as ResNet or DarkNet, for feature extraction, a neck module to refine feature representation, and a detection head for generating bounding boxes, confidence scores, and class probabilities. YOLOv8 preprocesses images through resizing and normalization, extracts and fuses hierarchical features to manage different scales, and uses bounding box regression. Trained with a custom loss function that balances bounding box precision, confidence, and class predictions, YOLOv8 is recognized for its real-time performance, making it ideal for rapid and accurate object detection applications.



V. PACKAGES

NumPy

The NumPy package is a fundamental library for numerical computing in Python. It provides support for large, multidimensional arrays and matrices, along with a collection of mathematical functions to operate on these arrays. NumPy's core feature is its powerful array object, ndarray, which enables efficient storage and manipulation of numerical data. The library includes functions for mathematical operations, linear algebra, statistical analysis, and Fourier transform. NumPy is widely used in scientific computing, data analysis, and machine learning due to its speed and flexibility. Its seamless integration with other scientific libraries, such as SciPy and pandas, makes it a cornerstone of the Python data science ecosystem.

Computer Vision

Computer vision is a domain of artificial intelligence and computer science dedicated to equipping machines with the ability to interpret and understand visual information from their surroundings. Its objective is to replicate human vision, allowing computers to analyse, process, and extract meaningful insights from images or videos. At the heart of computer vision is the extraction of features and patterns from visual data, encompassing tasks such as image classification, object detection, image segmentation, facial recognition, and scene understanding. These functions are essential for various real-world applications, including autonomous vehicles, medical imaging, surveillance systems,

Copyright to IJARSCT www.ijarsct.co.in DOI: 10.48175/IJARSCT-19253



352



International Journal of Advanced Research in Science, Communication and Technology (IJARSCT)

International Open-Access, Double-Blind, Peer-Reviewed, Refereed, Multidisciplinary Online Journal

Volume 4, Issue 2, July 2024

robotics, and augmented reality. Computer vision algorithms frequently employ deep learning models, particularly convolutional neural networks (CNNs), due to their capacity to learn hierarchical visual features. Techniques like image normalization, augmentation, and transfer learning—where knowledge from large datasets such as ImageNet is applied to specific tasks—are commonly used to improve model performance. The field is rapidly advancing with enhancements in deep learning, faster hardware, and extensive datasets, and recent innovations like generative adversarial networks (GANs) have broadened possibilities in image synthesis and style transfer. Despite these advancements, challenges persist, such as handling occlusions, varying viewpoints, and limited data. Researchers are working to improve model robustness, interpretability, and ethical considerations to ensure responsible use across diverse applications. As the technology progresses, computer vision has the potential to revolutionize industries, enhance daily life, and enable innovative applications once thought to be science fiction.

Pytorch

PyTorch is an open-source deep learning framework that has gained widespread popularity among researchers and practitioners due to its flexibility, ease of use, and dynamic computational graph features. It offers an efficient platform for developing and training neural networks, making it a powerful tool for various machine learning tasks. Unlike static computation graphs used by frameworks such as TensorFlow, PyTorch allows users to define and modify their models dynamically during runtime. This dynamic nature facilitates debugging and experimentation, as users can monitor data flow through the network and make adjustments on the fly. The core of PyTorch is its multi-dimensional array structure, known as tensors. Tensors are fundamental for building neural networks and are similar to NumPy arrays but come with added features like automatic differentiation, which is crucial for backpropagation during training. PyTorch also supports GPU acceleration, enabling faster computations on compatible hardware, which is essential for training large models with extensive datasets. PyTorch's torch.autograd module is central to its automatic differentiation and dynamic computation graphs. It automatically tracks operations on tensors and creates a computation graph to efficiently compute gradients for backpropagation. This simplifies the implementation of complex neural network architectures and optimizers by removing the need to manually calculate gradients. PyTorch is designed with a modular approach, offering a range of pre-defined layers and loss functions through the `torch` module, which simplifies network construction. Users can also create custom modules by subclassing the `torch.nn.Module` class.The training process in PyTorch generally involves four main steps: loading data, creating the model, computing loss, and optimizing. The 'torch.utils.data' module aids in data loading and batching, allowing users to concentrate on model and training processes. The 'torch.optim' module provides various optimization algorithms, such as Stochastic Gradient Descent (SGD), Adam, and RMSprop, which users can choose and fine-tune according to their specific needs. PyTorch also supports distributed training, allowing models to be trained across multiple GPUs or machines. Its active community has led to the development of various libraries and extensions, such as 'torchvision' for computer vision tasks and `torchaudio` for audio processing, further expanding its capabilities.

VI. EXPERIMENTAL RESULTS & PERFORMANCE EVALUATION

The implementation of the wild animal detection system using YOLO involves several key modules, each serving a specific purpose in the overall framework. The core of the system is the YOLO-based detection model, responsible for identifying and localizing wild animals in images and videos. The YOLO model architecture consists of the following components: a modified Darknet architecture as its backbone network responsible for feature extraction from input images, a detection head that consists of multiple convolutional layers predicting bounding boxes, confidence scores, and class probabilities for each grid cell, a loss function, which is a combination of localization loss, confidence loss, and class loss, designed to optimize the detection model during the training process, and a training strategy involving the optimization of the model's parameters using backpropagation and gradient descent to minimize the detection loss. These datasets contain labelled images and videos depicting various wild animal species, along with bounding box annotations indicating the location of each animal within the image. The annotated datasets are divided into training, validation, and testing sets to facilitate model training and evaluation. A variety of wild animal species and generalization capabilities. A preprocessing pipeline is employed to prepare input data for the YOLO models.

Copyright to IJARSCT www.ijarsct.co.in DOI: 10.48175/IJARSCT-19253





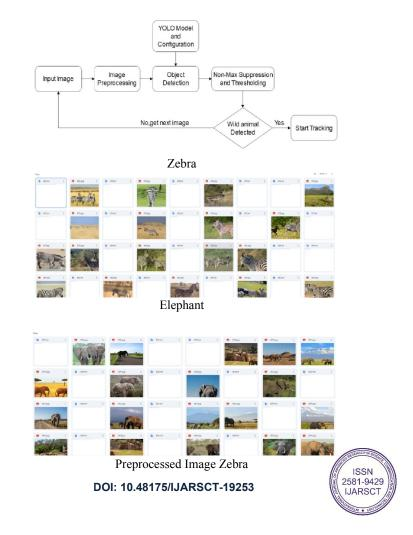
International Journal of Advanced Research in Science, Communication and Technology (IJARSCT)

International Open-Access, Double-Blind, Peer-Reviewed, Refereed, Multidisciplinary Online Journal

Volume 4, Issue 2, July 2024

include image resizing, normalization, and data augmentation. Images are resized to the required dimensions before feeding them into the YOLO model. Image pixel values are normalized to ensure consistent input data distribution, aiding in model convergence during training. Data augmentation techniques, such as random horizontal flipping, random cropping, and colour jittering, are applied to increase the diversity of the training data and improve the model's generalisation capabilities. The proposed system is designed to be deployable in diverse environments, including remote wildlife habitats and conservation areas. Depending on the specific deployment scenario, the system may utilise on-premises servers, cloud infrastructure, or edge computing devices to process image and video data in real-time. The deployment infrastructure includes high-performance servers equipped with GPUs for running the YOLO model and processing large volumes of image and video data, cloud-based deployment using services like Amazon Web Services (AWS) or Microsoft Azure for scalability and flexibility, and lightweight and portable devices such as NVIDIA Jetson or Raspberry Pi for deploying the system in remote or resource-constrained environments. The wild animal detection system can be integrated with existing wildlife monitoring platforms, such as camera trap networks, UAVs, or ground-based sensors. This integration enables seamless data collection, analysis, and visualization, facilitating timely decision-making and conservation efforts. Integration with monitoring platforms involves data acquisition, real-time processing, and data visualization. Captured images and videos using camera traps, UAVs, or ground-based sensors are fed into the detection system. The YOLO model is then utilized for real-time processing of image and video data to detect and localize wild animals. Finally, the detection results are presented in a user-friendly format, such as maps or dashboards, for easy interpretation and decision-making by conservationists and wildlife managers.

System Architecture



Copyright to IJARSCT www.ijarsct.co.in



International Journal of Advanced Research in Science, Communication and Technology (IJARSCT)


IJARSCT

International Open-Access, Double-Blind, Peer-Reviewed, Refereed, Multidisciplinary Online Journal


Volume 4, Issue 2, July 2024



Detect animal



Detect animal



VII. ACCURACY GRAPH

Accuracy graph visually represents the performance of a model by plotting its accuracy against various conditions or parameters. Typically, the x-axis shows different experimental settings such as training epochs or hyperparameter values, while the y-axis indicates accuracy metrics. This graph is crucial for illustrating how accuracy improves or varies with changes in the model or training process. Clear labeling, a legend, and precise axis titles are essential for readability. The accompanying discussion should interpret the graph, highlighting significant trends and their implications for the model's performance and reliability.

Copyright to IJARSCT www.ijarsct.co.in DOI: 10.48175/IJARSCT-19253



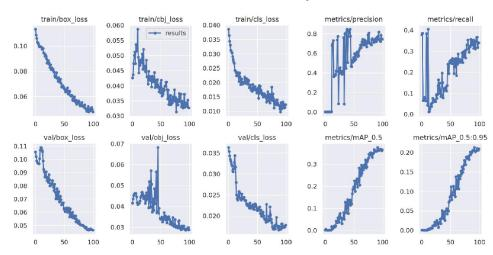
355



International Journal of Advanced Research in Science, Communication and Technology (IJARSCT)

International Open-Access, Double-Blind, Peer-Reviewed, Refereed, Multidisciplinary Online Journal

Volume 4, Issue 2, July 2024



VIII. LIMITATION

While the proposed wildlife tracker project using YOLOv8 aims to significantly enhance the efficiency of wildlife monitoring, it has several limitations. Firstly, the system's performance heavily relies on the quality and diversity of the training dataset. If the dataset lacks sufficient variation in species or environmental conditions, the model's accuracy may be compromised, leading to potential misidentifications or missed detections. Additionally, YOLOv8, like other deep learning models, requires substantial computational resources for training and real-time analysis, which could limit its deployment in resource-constrained settings. The system also faces challenges related to environmental factors such as poor lighting or obstructed views, which may affect detection accuracy. Moreover, the reliance on camera traps and image-based data means that the system may not effectively monitor species that are elusive or seldom captured in images. Finally, while the system provides real-time analysis, it may not fully address the complexities of animal behavior and habitat changes, which are critical for comprehensive conservation efforts.

IX. FUTURE SCOPE

To enhance the effectiveness of the wildlife tracking system using YOLO, several improvements and integrations are essential. First, refining the YOLO model by leveraging larger, more diverse annotated datasets tailored to various wildlife species and environments can significantly boost model accuracy. Employing advanced techniques like domain adaptation will further enhance the model's ability to generalize across different habitats. In addition, extending the system's capabilities to not only detect but also classify specific wildlife species in real-time is crucial. This involves implementing species recognition models that are trained on extensive species databases, thus providing detailed insights that are invaluable for researchers and conservationists. Developing models that can identify unique behaviors and patterns will support ecological studies and aid in conservation planning. Moreover, enhancing the system with multi-modal sensors, such as infrared cameras and acoustic sensors, will improve its functionality. By combining visual data with thermal imaging and sound analysis, the system will be better equipped to detect nocturnal or elusive wildlife. This involves developing lightweight models or utilizing model compression techniques to ensure efficient processing with minimal latency. Establishing collaborative networks of distributed wildlife detection systems equipped with YOLO can further enhance performance. Implementing federated learning approaches will allow for collective improvement of the model while maintaining data privacy and security. Incorporating environmental context awareness into the system will help it account for factors such as weather conditions, vegetation density, and terrain topography. Adapting detection algorithms to these varying environmental challenges will ensure robust performance across different ecological settings. Additionally, improving the user interface with intuitive visualization tools and interactive features will facilitate real-time monitoring and data analysis. Accessibility features should also be included to cater to diverse user needs, including customizable feedback options for visually impaired users.For long-term effectiveness, mechanisms for ongoing system monitoring and maintenance are necessary. This incluses implementing automated

Copyright to IJARSCT www.ijarsct.co.in DOI: 10.48175/IJARSCT-19253





International Journal of Advanced Research in Science, Communication and Technology (IJARSCT)

International Open-Access, Double-Blind, Peer-Reviewed, Refereed, Multidisciplinary Online Journal

Volume 4, Issue 2, July 2024

health checks, remote diagnostics, and predictive maintenance algorithms to address potential hardware or software failures proactively. Lastly, addressing ethical considerations and promoting community engagement is crucial. Transparent policies and stakeholder engagement, including partnerships with local communities, indigenous groups, and conservation organizations, will ensure responsible use of technology in wildlife conservation efforts.

X. CONCLUSION

The development and implementation of a wild animal detection system using YOLO represents a significant advancement in leveraging computer vision technology for wildlife conservation and environmental monitoring. This system harnesses the power of deep learning and real-time object detection to accurately identify and classify diverse species of wild animals in their natural habitats. Throughout the development process, key modules such as data collection, preprocessing, model training, and deployment have been meticulously designed and executed. The use of YOLO, with its efficient architecture and advanced features, has enabled the system to achieve high accuracy and realtime performance essential for practical applications. The feasibility study conducted highlighted the system's capability to operate effectively across various environmental conditions, making it suitable for deployment in remote wildlife habitats and conservation areas. By integrating robust security measures, backup mechanisms, and recovery protocols, the system ensures data integrity, availability, and resilience against potential threats or disruptions. From a practical standpoint, the system offers invaluable support to wildlife researchers, conservationists, and environmental agencies by providing timely and accurate data on wildlife populations and behavior. This information is crucial for making informed decisions related to conservation efforts, habitat management, and biodiversity preservation. Looking forward, continuous enhancements in model optimization, performance tuning, and dataset augmentation will further refine the system's capabilities and expand its applicability to broader conservation initiatives worldwide. Collaboration with domain experts, stakeholders, and local communities will be pivotal in adapting the system to meet specific regional conservation challenges and wildlife monitoring requirements.

REFERENCES

- [1]. Bochkovskiy, A., Wang, C. Y., & Liao, H. Y. M. (2020). YOLOv4: Optimal speed and accuracy of object detection. arXiv preprint arXiv:2004.10934.
- [2]. Buckland, S. T., et al. (2001). Introduction to Distance Sampling: Estimating Abundance of Biological Populations. Oxford University Press.
- [3]. Jiang, H., et al. (2021). Efficient real-time object detection using YOLO for mobile and embedded devices. IEEE Access, 9, 114076-114087.
- [4]. Kozlov, A., et al. (2020). Datasets for object detection in wildlife images. Ecological Informatics, 55, 101051.
- [5]. LeCun, Y., Bengio, Y., & Hinton, G. (2015). Deep learning. Nature, 521(7553), 436-444.
- [6]. Nichols, J. D., et al. (2019). Toward effective monitoring and conservation of wildlife populations. Ecology and Evolution, 9(3), 1567-1580.
- [7]. Norouzzadeh, M. S., et al. (2018). A deep learning approach to monitoring elephant populations. PLOS ONE, 13(8), e0203250.
- [8]. Redmon, J., Divvala, S., &Girshick, R. (2016). You only look once: Unified, real-time object detection. In Proceedings of the IEEE Conference on Computer Vision and Pattern Recognition (CVPR), 779-788.
- [9]. Redmon, J., & Farhadi, A. (2018). YOLOv3: An incremental improvement. arXiv preprint arXiv:1804.02767.

